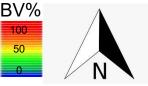
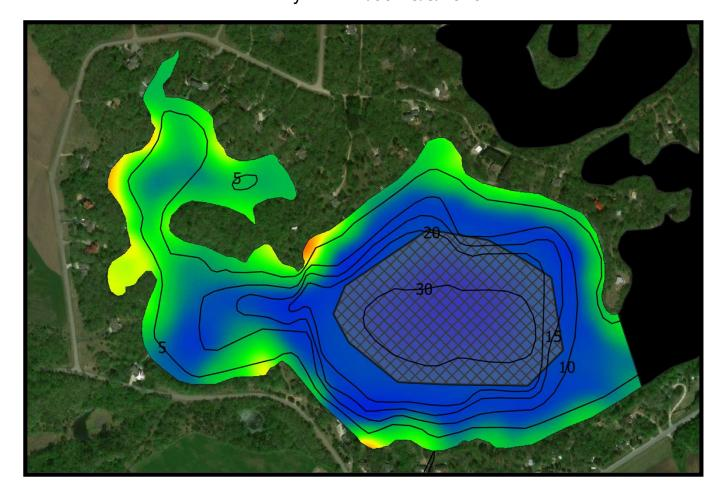


Bolfing Lake

Curlyleaf Pondweed **Meandering Delineation** Survey Date: 4/30 - 5/8/2020







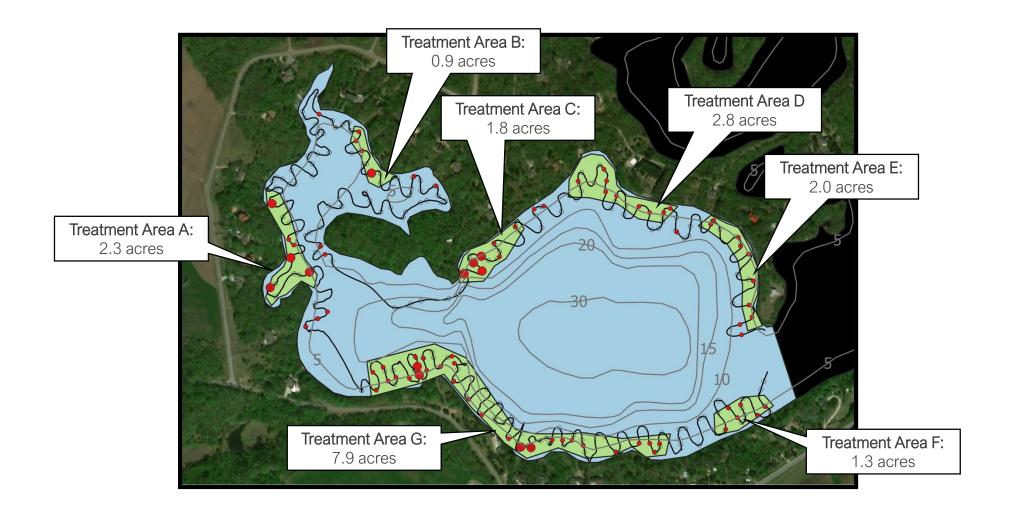
Plant biovolume by sonar and Biobase SAAS. Plant biovolume is the percentage of aquatic plants occupying the water column at a given point. Values of 0 (Blue) indicate no plants and 1 (Red) indicate plants at the surface of the water. Plant volume is not species specific (i.e., it includes more than curlyleaf pondweed). Hatched areas show where sonar data were too poor to generate an estimate or where surveys did not occur.



Bolfing Lake

Curlyleaf Pondweed Meandering Delineation Survey Date: 4/30 - 5/8/2020





Bolfing Lake (73008800) delineated treatment area is 19 of 70 littoral acres (27%). Select a maximum of 10.5 acres (i.e., 15% of littoral zone) for proposed treatment.